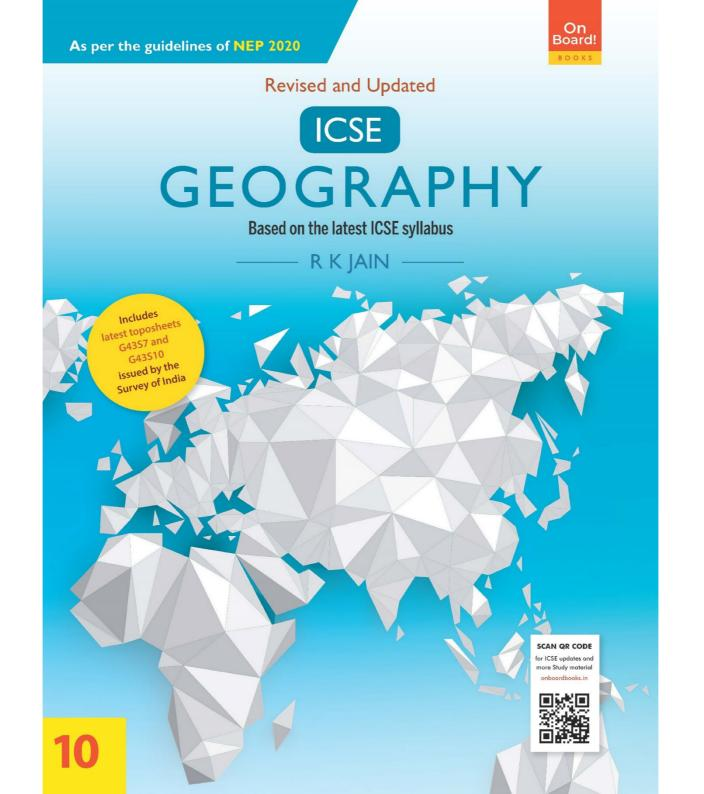
# On Board

### BOOKS



On Board!

BOOKS

# CONTENTS

- 1. PRACTICAL GEOGRAPHY STUDY OF TOPOGRAPHICAL MAPS
- 2. STUDY OF TOPOGRAPHICAL SHEET NO. G43S7
- 3. STUDY OF TOPOGRAPHICAL SHEET NO. G43S10
- 4. PRACTICAL GEOGRAPHY MAP OF INDIA
- 5. INDIA LOCATION, EXTENT AND PHYSICAL FEATURES
- 6. INDIA THE CLIMATIC CONDITIONS
- 7. INDIA SOIL RESOURCES
- 8. INDIA NATURAL VEGETATION
- 9. INDIA WATER RESOURCES
- 10. INDIA MINERAL RESOURCES (IRON ORE, MANGANESE, COPPER AND BAUXITE)
- 11. INDIA ENERGY RESOURCES (CONVENTIONAL)
- 12. INDIA ENERGY RESOURCES (NON-CONVENTIONAL)
- **13. INDIA AGRICULTURE**

14. INDIA – AGRICULTURE (CROPS I – RICE, WHEAT AND MILLETS)

15. INDIA – AGRICULTURE (CROPS II – PULSES, OILSEEDS AND SUGAR CANE)

16. INDIA – AGRICULTURE (CROPS III – COTTON AND JUTE)

17. INDIA – AGRICULTURE (CROPS IV – TEA AND COFFEE)

- **18. INDIA INDUSTRIES**
- **19. INDIA AGRO-BASED INDUSTRIES**

20. INDIA – MINERAL-BASED INDUSTRIES

21. INDIA – MEANS OF TRANSPORT

22. IMPACT OF WASTE ACCUMULATION

23. NEED FOR WASTE MANAGEMENT AND METHODS OF SAFE DISPOSAL

24. NEED AND METHODS FOR REDUCING, REUSING AND RECYCLING WASTE

**GEO-GLOSSARY 255** 





### ICSE GEOGRAPHY Class 10

Chapter 4: Practical Geography – Map of India

#### **MOUNTAINS, PEAKS, PLATEAUS, PLAINS AND DESERT**

#### MOUNTAINS, PEAKS, PLATEAUS, PLAINS AND DESERTS:

Himalayas, Karakoram, Aravali, Vindhyas, Satpura, Western and Eastern Ghats, Nilgiris, Garo, Khasi, Jaintia, Mount Godwin Austin (K2), Mount Kanchenjunga. Deccan Plateau, Chota Nagpur Plateau. Gangetic Plains and Coastal plains – (Konkan, Kanara, Malabar, Coromandel, Northern Circars). Thar (The Great Indian Desert).



On Board!

BOOKS

#### RIVER, WATER BODIES AND PASSES

RIVERS: Indus, Ravi, Beas, Chenab, Jhelum, Satluj, Ganga, Yamuna, Ghaghra, Gomti, Gandak, Kosi, Chambal, Betwa, Son, Damodar, Brahmaputra, Narmada, Tapi, Mahanadi, Godavari, Krishna, Kaveri, Tungabhadra

WATER BODIES: Gulf of Kachchh, Gulf of Khambhat, Gulf of Mannar, Palk Strait, Andaman Sea, Chilika Lake, Wular Lake

**PASSES:** Karakoram, Nathu-La Passes

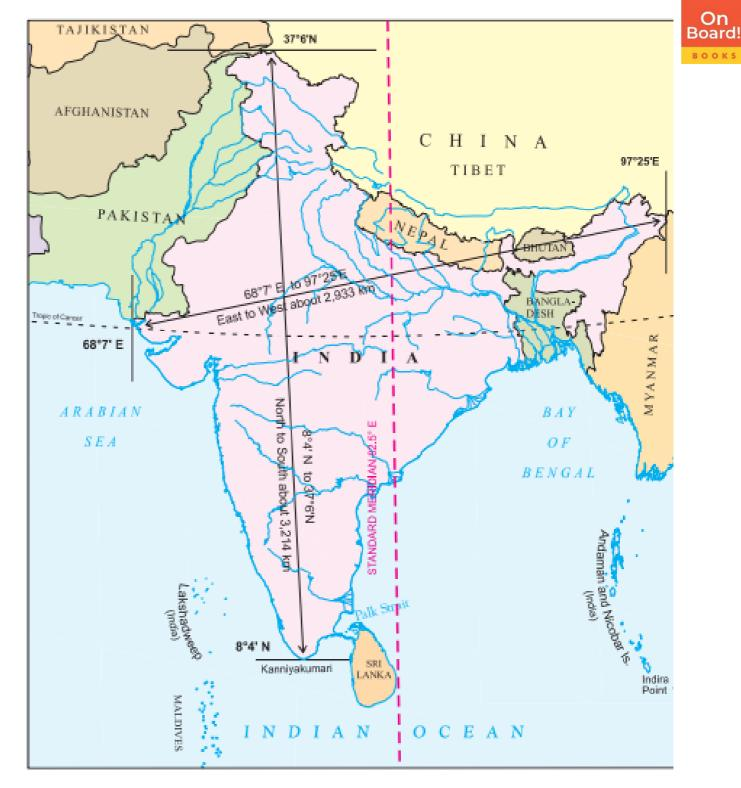


#### LOCATION AND EXTENT OF INDIA NEIGHBOURS:

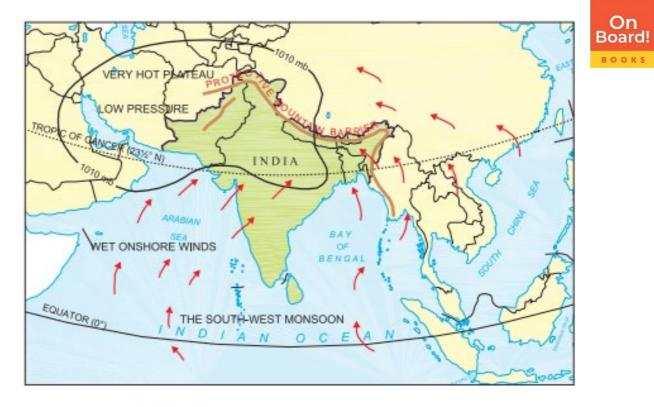
#### **NEIGHBOURS:**

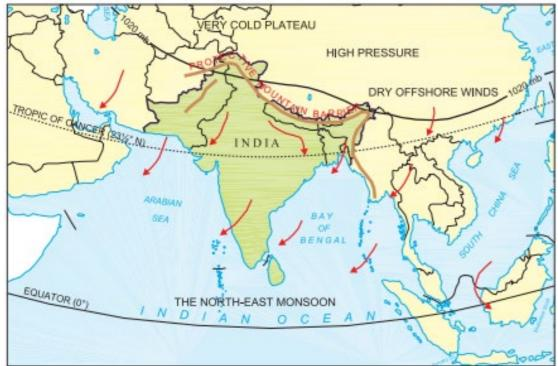
Pakistan, Afghanistan, China, Nepal, Bhutan, Myanmar, Bangladesh, Sri Lanka and Maldives

STANDARD MERIDIAN OF INDIA AT 82.5° EAST



#### **DISTRIBUTION OF WINDS**





#### DISTRIBUTION OF MINERALS IRON ORE:

**IRON ORE:** Singhbhum, Mayurbhanj, Keonjhar, Chandrapur, Bailadila, Koraput, Goa, Kudremukh

**COAL:** Jharia, Raniganj, Bokaro, Singrauli, Korba, Talcher, Neyveli

**PETROLEUM:** Mumbai High (Offshore Oilfield), Cambay, Ankleshwar, Digboi

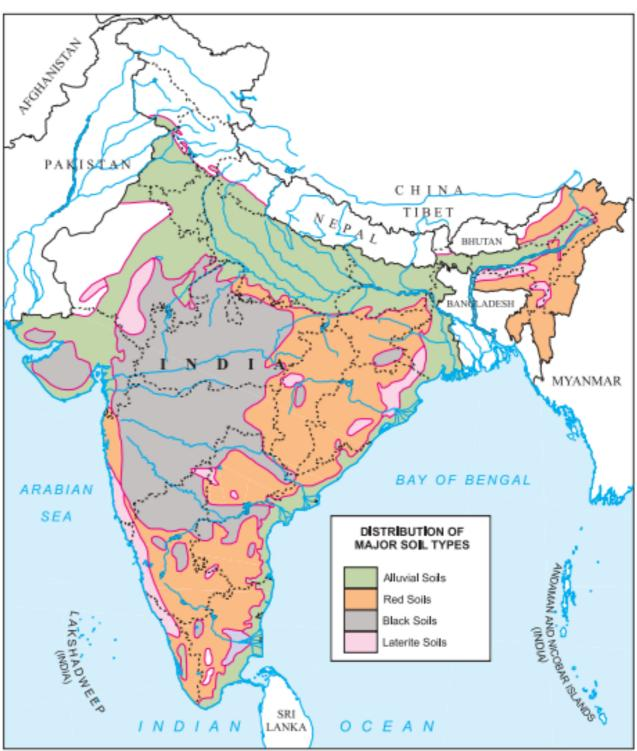


#### SOIL DISTRIBUTION



#### SOIL DISTRIBUTION

Alluvial, Laterite, Black and Red Soil.

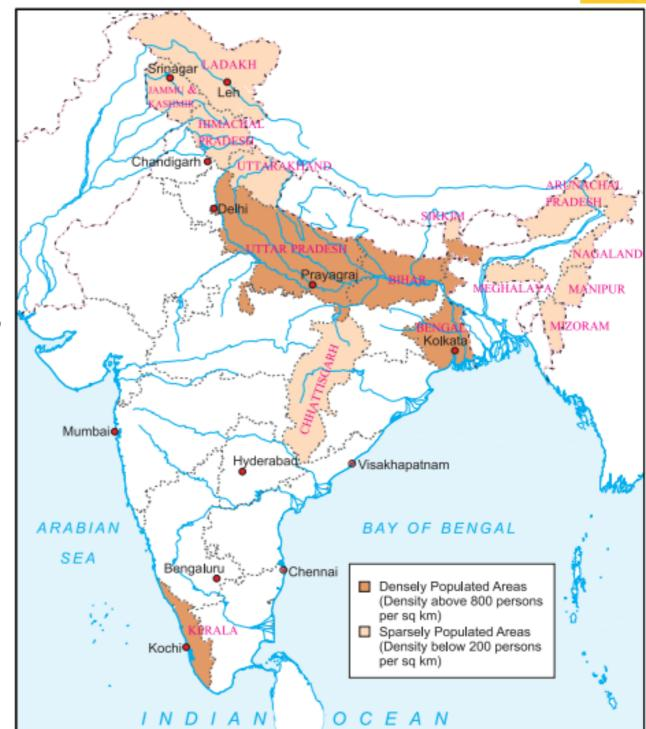


#### On Board!

#### **CITIES AND POPULATION**

**CITIES:** Delhi, Mumbai, Kolkata, Chennai, Hyderabad, Bengaluru, Kochi, Chandigarh, Srinagar, Visakhapatnam, Prayagraj

**POPULATION:** Distribution of Population (dense and sparse)





## THANK YOU